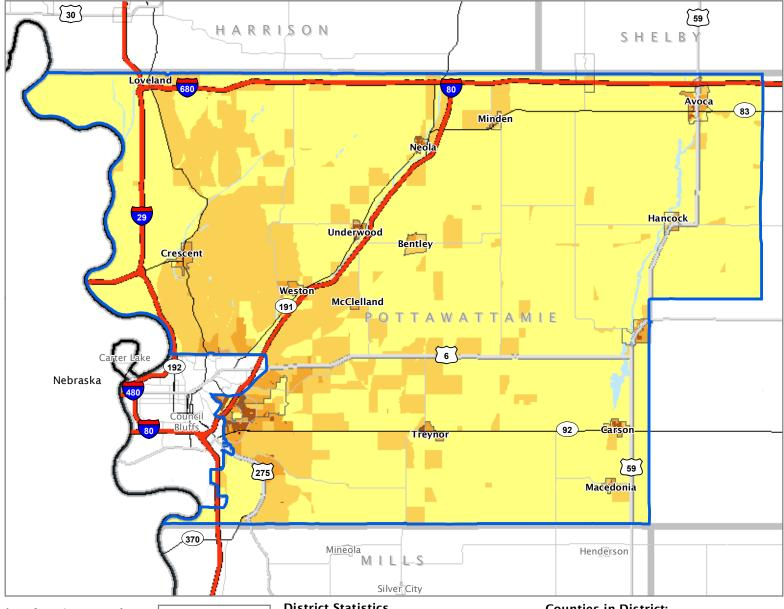
2010 Census: Iowa House District Profile

Iowa House District 22



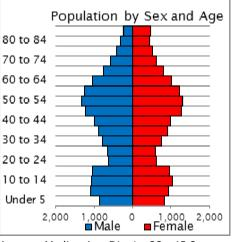
District Statistics

District Area: 703.5 mi² District Perimeter: 141.8 mi

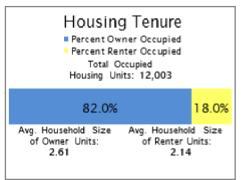
Average House District Area: 561.9 mi² Average House District Perimeter: 112.1 mi 2010 District Population: 30,542

Percentage of Urban Population: 45.2% Percentage of Rural Population: 54.8%

District Population Density: 43.4 persons per mi² Average House District Density: 680.9 persons per mi²



Average Median Age District 22: 45.3 Average House District Median Age: 42.3



Statewide Average Owner Occupied: 72.1% Statewide Average Renter Occupied: 27.9%

District Race Breakdown*

97.9% - White (91.3%)

0.3% - Black or African American (2.9%)

0.4% - Asian (1.7%)

0.2% - American Indian/Alaska Native (0.4%)

0.0% - Native Hawaiian/Pacific Islander (0.1%)

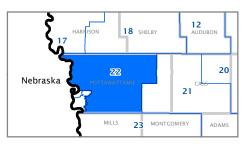
0.4% - Some Other Race (1.8%)

0.8% - Two or More Races (1.8%)

District Ethnicity*

1.9% - Hispanic/Latino - of any race (5.0%)

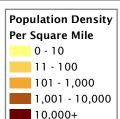
*Statewide Percentages in Parenthesis





Iowa Legislative Services Agency

Date produced: 1/22/2013



Counties in District:

(Name / Population within District / % of District) Pottawattamie County / 30,542 / 100%