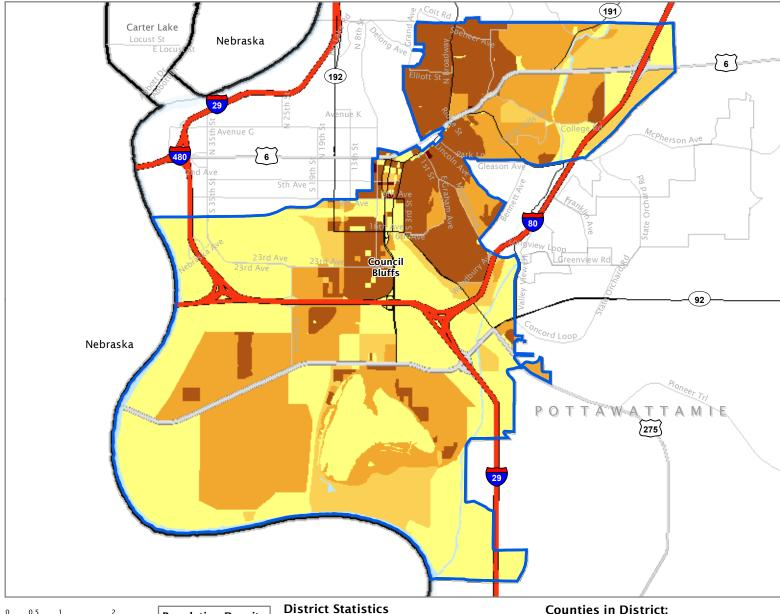
2010 Census: Iowa House District Profile

Iowa House District 16



Population Density Per Square Mile 0 - 10 11 - 100 101 - 1,000 1,001 - 10,000 Sources: 2010 U.S. Census Bureau

10,000+

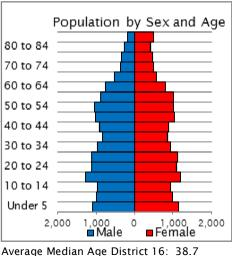
Iowa Legislative Services Agency

Date produced: 1/22/2013

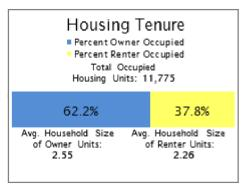
District Statistics District Area: 31.6 mi²

District Perimeter: 37.6 mi Average House District Area: 561.9 mi² Average House District Perimeter: 112.1 mi 2010 District Population: 30,235 Percentage of Urban Population: 100.0%

Percentage of Rural Population: 0.0% District Population Density: 957.5 persons per mi² Average House District Density: 680.9 persons per mi²



Average House District Median Age: 42.3



Statewide Average Owner Occupied: 72.1% Statewide Average Renter Occupied: 27.9%

District Race Breakdown*

91.1% - White (91.3%)

1.9% - Black or African American (2.9%)

0.7% - Asian (1.7%)

0.5% - American Indian/Alaska Native (0.4%)

0.0% - Native Hawaiian/Pacific Islander (0.1%)

3.8% - Some Other Race (1.8%)

2.0% - Two or More Races (1.8%)

District Ethnicity*

Pottawattamie County / 30,235 / 100%

8.4% - Hispanic/Latino - of any race (5.0%)

*Statewide Percentages in Parenthesis

